| Work Package | WP4 - WIDEPREAD WELCOMING | | | |
|--|------------------------------|---------------------|--|--------------|
| Deliverables | D.4.1.2.d | | | |
| Deliverable name | Reporting on innovative tool | | | |
| Document History | Ory Version Issue Date | | | Distribution |
| | V1 | 03. 2022 | | partners |
| Partner (name and number) | | P1 UniZD | | |
| Main editor/s | | Tomislav Varžić | | |
| E-Mail contact for further information | | tomislav@subjekt.eu | | |

A1: About the innovative tool – EXCOVER application

As part of work package 4 (Widespread welcoming) activity 1 (Involvement of the local population in the identification of the cultural heritage) of the EXCOVER project, deliverable 4.1.2 was to create and study innovative solutions and tools to share the results with local communities and tourists. In order to achieve this, the innovative EXCOVER mobile application was created.

This innovative tool enables local population of Lika-Senj County, Primorje-Gorski Kotar County and Karlovac County to identify cultural and natural heritage of their region and to get involved in creating future tourist offers. Currently, the innovative tool has Croatian and English translations. The EXCOVER application has two modes of operation: Exploration and addition of new points of interest (POIs). The first mode of operation, "Explore", consists of the landmarks that were identified during field work with the local population (4.1.1). Each POI is marked on a live map that is tracking user's geolocation, enabling them to easily reach it. Right below the live map, users can find description of each POI. For the sake of gathering as much information about the POIs from the local population as possible, during the creation of the innovative tool, options such as commenting, rating, and uploading photographs for the existing POIs were included. All the uploaded comments were taken into account and uploaded photographs were added to the gallery of the existing POIs after the review. Each POI has its own gallery and each photograph in the application can be enlarged. The second mode of operation, "Add new landmark", allows users to add the places they think would be of interest to tourists and which were not included in the list of existing points of interest. If they want to add new points of interest, users need to provide its geolocation and description, while also enabling them to upload their photographs of the new POI. Geolocation can be entered either manually (when user is not physically present at the location of the POI they want to add) or automatically (letting the application pick up their geolocation while present at the POI). New points of interest are added to the application after reviewing all the provided information.

It is important to note that EXCOVER innovative tool is quite light, and since the application and data are separate, the application is extremely customizable. Everything in the application can be changed quite quickly – from graphical design to even adding translations to new languages. Unlimited number of translations to new languages can be added quite easily, and there is also a possibility to add self-guided tours (stories) of unlimited complexity to the application. Since a live map is integrated into the innovative tool, it is even possible to add points of interest from the regions in different countries.

The innovative tool has been published on iStore and Google Play. It can be downloaded for free on the following links:

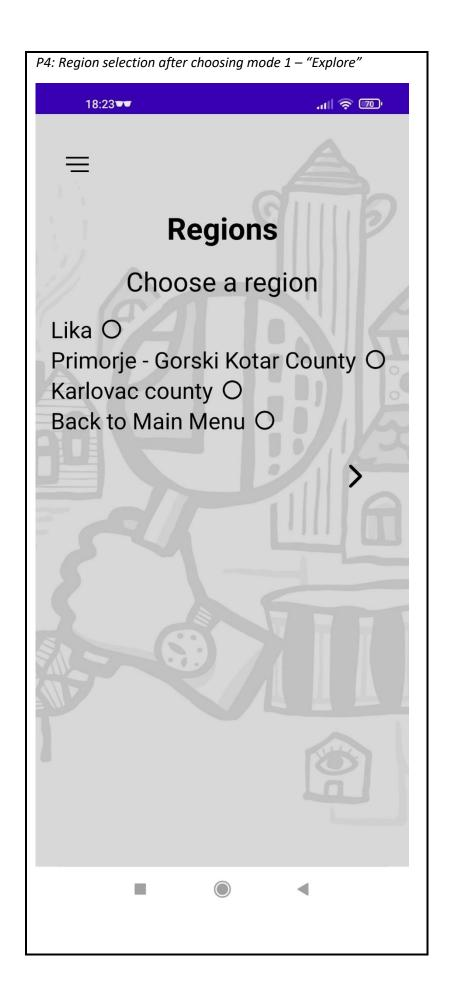
Google Play: https://play.google.com/store/apps/details?id=com.eu.subjekt.excover

iStore: https://apps.apple.com/gb/app/excover-app/id1590425052



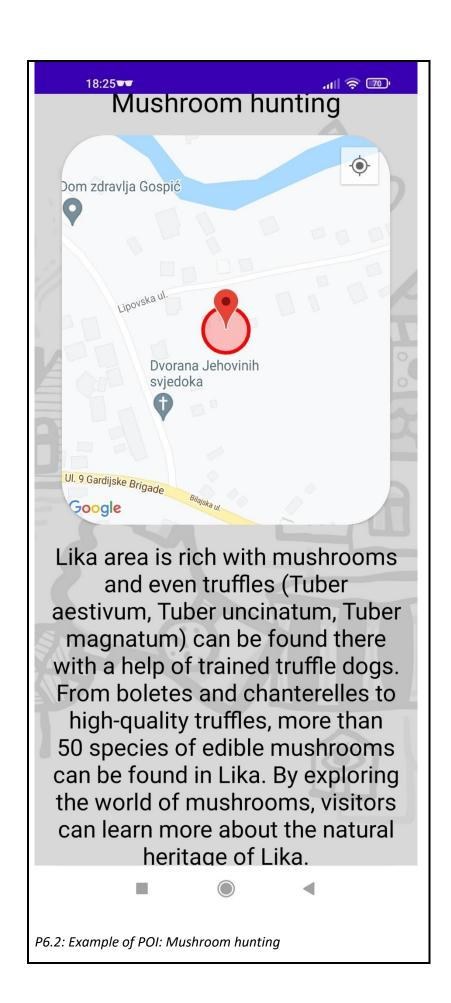


P3: Main screen and modes of operation 18:23 all 🛜 🔟 Welcome to EXCOVER application! Interreg Italy - Croatia Explore Lika, Grobnik and Karlovac County and discover landmarks recommended by the local population! Or add new attractions that you discovered while visiting the area. Explore O Add new landmark O End O



P5: Part of the list of POIs for Gospić, Lika region 18:23 ·네 송 🔟 Gospić Choose a landmark: Autumn in Lika O Baške Oštarije O Bilaj O The Cathedral of Annunciation of the Blessed Virgin Mary GROCKS O Adventure park Likos O Murkovic Mill O Open University Ante Starčević O Jasikovac O Ranch Linden Tree O Ranch Vel'ki Mlin O Rizvan city O Sport fishing O Memorial Home of Ante Starčević Lika museum O Nikola Tesla Memorial Home O Statue of Marta Vodarica O Statue of Nikola Tesla O Tower of Aga Senković O

| P6.1: Example of POI: Mushroom hunting | | |
|--|--|--|
| | | |
| | | |
| | | |
| | | |
| | | |
| | | |
| | | |
| | | |
| | | |
| | | |

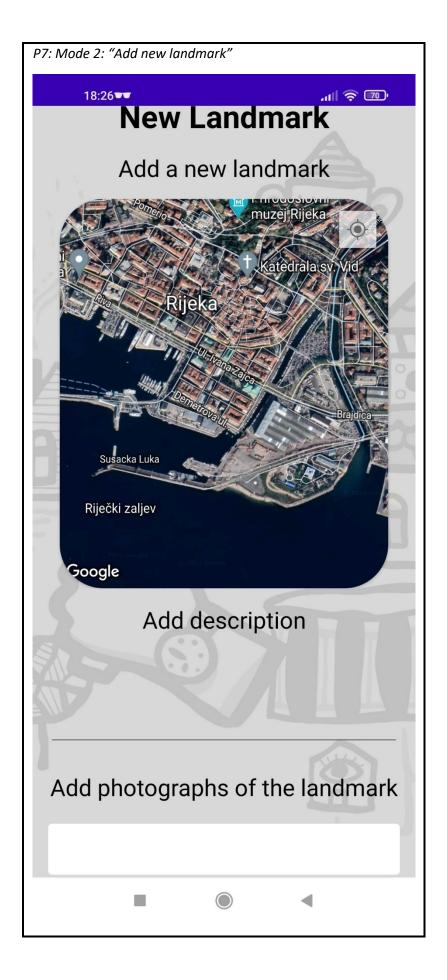




and even truffles (Tuber aestivum, Tuber uncinatum, Tuber magnatum) can be found there with a help of trained truffle dogs. From boletes and chanterelles to high-quality truffles, more than 50 species of edible mushrooms can be found in Lika. By exploring the world of mushrooms, visitors can learn more about the natural heritage of Lika.



Leave a comment, upload a photo or rate the landmark Back to Gospić O



A3: Final presentation of the situation

Field data collection period: September 1, 2021 – February 1, 2022

A total of 135 points of interest (POIs) have been added into the EXCOVER innovative tool, of which 34 are POIs for the Karlovac County, 32 POIs for the Primorje-Gorski Kotar County and 69 POIs for the Lika-Senj County (30 for Gospić, 19 for Perušić and 20 for Lovinac).

The table below contains information about all the collected points of interest, along with their respective regions, number of photographs uploaded for them and date of addition of each POI into the innovative tool. The table is sorted by region.

| Point of interest (POI) | Region | Number of photographs | Date of addition |
|-------------------------|--------------------|-----------------------|------------------|
| Autumn in Lika | Lika - Senj County | 0 | 7.9.2021 |
| Baške Oštarije | Lika - Senj County | 5 | 7.9.2021 |
| Bilaj | Lika - Senj County | 0 | 7.9.2021 |
| The Cathedral of | Lika - Senj County | 0 | 7.9.2021 |
| Annunciation of the | | | |
| Blessed Virgin Mary | | | |
| GROCKS | Lika - Senj County | 0 | 7.9.2021 |
| Adventure park Likos | Lika - Senj County | 0 | 7.9.2021 |
| Murković Mill | Lika - Senj County | 5 | 7.9.2021 |
| Open University Ante | Lika - Senj County | 1 | 7.9.2021 |
| Starčević | | | |
| Jasikovac | Lika - Senj County | 0 | 7.9.2021 |
| Ranch Linden Tree | Lika - Senj County | 0 | 7.9.2021 |
| Ranch Vel'ki Mlin | Lika - Senj County | 0 | 7.9.2021 |
| Rizvan City | Lika - Senj County | 0 | 7.9.2021 |
| Sport fishing | Lika - Senj County | 0 | 7.9.2021 |
| Memorial Home of | Lika - Senj County | 0 | 7.9.2021 |
| Ante Starčević | | | |
| Lika Museum | Lika - Senj County | | 7.9.2021 |
| Nikola Tesla Memorial | Lika - Senj County | 2 | 7.9.2021 |
| Home | | | |
| Statue of Marta | Lika - Senj County | 0 | 7.9.2021 |
| Vodarica | | | |
| Statue of Nikola Tesla | Lika - Senj County | 0 | 7.9.2021 |
| Tower of Aga Senković | Lika - Senj County | 4 | 7.9.2021 |
| Vaganski vrh | Lika - Senj County | 0 | 7.9.2021 |
| Brušane | Lika - Senj County | 0 | 7.9.2021 |
| Visočica | Lika - Senj County | 0 | 7.9.2021 |
| Ribnik | Lika - Senj County | 2 | 7.9.2021 |
| Chapel of St. Ivan | Lika - Senj County | 0 | 7.9.2021 |
| Nepomuk | | | |
| Educational Trails | Lika - Senj County | 0 | 7.9.2021 |
| Hiking trail Krčmar | Lika - Senj County | 0 | 7.9.2021 |

| Hiking trail Oštra | Lika - Senj County | 0 | 7.9.2021 |
|-------------------------|--------------------|----------|----------|
| Kolakovac park | Lika - Senj County | 0 | 7.9.2021 |
| Mushroom hunting | Lika - Senj County | 1 | 7.9.2021 |
| Patron Saint's Day | Lika - Senj County | 0 | 7.9.2021 |
| Lake Sveti Rok | Lika - Senj County | 0 | 7.9.2021 |
| Master's Road | Lika - Senj County | 0 | 7.9.2021 |
| Zdunić kula | Lika - Senj County | 0 | 7.9.2021 |
| Zir mountain | Lika - Senj County | 0 | 7.9.2021 |
| Sveto brdo | Lika - Senj County | 0 | 7.9.2021 |
| Village Smokrić | Lika - Senj County | 0 | 7.9.2021 |
| Velebit | Lika - Senj County | 0 | 7.9.2021 |
| Tulove grede | Lika - Senj County | 0 | 7.9.2021 |
| Church of St. Michael | Lika - Senj County | 0 | 7.9.2021 |
| Church of St. Roch | Lika - Senj County | 0 | 7.9.2021 |
| Cycling routes | Lika - Senj County | 0 | 7.9.2021 |
| Hostel Sveti Rok | Lika - Senj County | 5 | 7.9.2021 |
| Cultural Information | Lika - Senj County | 0 | 7.9.2021 |
| Center | . , | | |
| Lika Potato Day | Lika - Senj County | 0 | 7.9.2021 |
| Rivers of Lovinac | Lika - Senj County | 0 | 7.9.2021 |
| Speleological objects | Lika - Senj County | 0 | 7.9.2021 |
| Sports and | Lika - Senj County | 0 | 7.9.2021 |
| recreational center | . , | | |
| Cvituša | | | |
| Spring of Wisdom | Lika - Senj County | 0 | 7.9.2021 |
| Travic mill | Lika - Senj County | 0 | 7.9.2021 |
| Village Vranik | Lika - Senj County | 0 | 7.9.2021 |
| Tsar Fir | Lika - Senj County | 0 | 7.9.2021 |
| Lake Kruščica | Lika - Senj County | 0 | 7.9.2021 |
| Perušić Old Town | Lika - Senj County | 0 | 7.9.2021 |
| Inscribed Stone | Lika - Senj County | 0 | 7.9.2021 |
| Church of St. Vitus | Lika - Senj County | 0 | 7.9.2021 |
| Church of the | Lika - Senj County | 3 | 7.9.2021 |
| Exaltation of the Saint | , | | |
| Cross | | | |
| Kosinj Bridge | Lika - Senj County | 1 | 7.9.2021 |
| Church of the Holy | Lika - Senj County | 0 | 7.9.2021 |
| Trinity | | | |
| Cave Park Grabovača | Lika - Senj County | 3 | 7.9.2021 |
| NGO Dedi | Lika - Senj County | 4 | 7.9.2021 |
| Kalić Rock | Lika - Senj County | 0 | 7.9.2021 |
| Kaluđerovac | Lika - Senj County | 0 | 7.9.2021 |
| Kosinj Valley | Lika - Senj County | 0 | 7.9.2021 |
| Kristijan Kreković | Lika - Senj County | 4 | 7.9.2021 |
| Exhibition | , , | | |
| Marko Abyss | Lika - Senj County | 0 | 7.9.2021 |
| River Lika | Lika - Senj County | 0 | 7.9.2021 |
| Ćojluk | Lika - Senj County | 0 | 7.9.2021 |
| Stilanova Lika | Lika - Senj County | 4 | 7.9.2021 |
| HKUD Perušić | Lika - Senj County | 0 | 7.9.2021 |
| | , | <u> </u> | |

| Old Town Bosiljevo | Karlovac County | 5 | 30.9.2021 |
|--|----------------------------------|----------|------------|
| Cetin Fortress | Karlovac County Karlovac County | <u>5</u> | 30.9.2021 |
| Old Town Drežnik | Karlovac County Karlovac County | 4 | 30.9.2021 |
| | • | | |
| Old Town Dubovac | Karlovac County | 3 | 30.9.2021 |
| Old Town Ogulin | Karlovac County | 2 | 30.9.2021 |
| Frankopan City | Karlovac County | 3 | 30.9.2021 |
| Novigrad | 1/2-1 C 1 | 2 | 20.0.2024 |
| Old Town Ozalj | Karlovac County | 2 | 30.9.2021 |
| The City Star Karlovac | Karlovac County | 1 | 30.9.2021 |
| The Old Town of Slunj | Karlovac County | 4 | 30.9.2021 |
| Old Town Modruš | Karlovac County | 5 | 30.9.2021 |
| Chesnut festival | Karlovac County | 0 | 14.1.2022 |
| Bosiljevo | | | |
| The History of the Frankopan family | Karlovac County | 0 | 14.1.2022 |
| Cetingrad tambourine | Karlovac County | 0 | 14.1.2022 |
| Franciscan monastery | Karlovac County | 0 | 14.1.2022 |
| Eugen Kvaternik | Karlovac County | 0 | 14.1.2022 |
| Ranch Deer Valley | Karlovac County | 0 | 14.1.2022 |
| Barac's Caves | Karlovac County | 0 | 14.1.2022 |
| Karlovac Beer Days | Karlovac County | 0 | 14.1.2022 |
| St. John's Bonfire | Karlovac County | 0 | 14.1.2022 |
| Đula abyss | Karlovac County | 0 | 14.1.2022 |
| Ivana Brlić Mažuranić | Karlovac County | 0 | 14.1.2022 |
| and the brand "Town | Karlovac County | O | 14.1.2022 |
| of fairy tales" | | | |
| Ivana's House of Fairy | Karlovac County | 0 | 14.1.2022 |
| Tales | Karlovac County | O | 14.1.2022 |
| Lake Sabljaci | Karlovac County | 0 | 14.1.2022 |
| Mount Klek | Karlovac County | 0 | 14.1.2022 |
| Farkas Tambourines | Karlovac County | 0 | 14.1.2022 |
| Two historic roads – | Karlovac County | 0 | 14.1.2022 |
| Louisiana and Carolina | Karlovac County | U | 14.1.2022 |
| In the Footsteps of | Karlovac County | 0 | 14.1.2022 |
| Slava Raškaj | Ratiovac County | U | 14.1.2022 |
| The Homeland | Karlovac County | 0 | 14.1.2022 |
| | National Coulity | U | 14.1.2022 |
| Museum Ozalj | Various County | 0 | 14 1 2022 |
| Aquatika – Karlovac | Karlovac County | U | 14.1.2022 |
| freshwater aquarium | Karlayaa Carretii | | 14 1 2022 |
| Karlovačko Beer | Karlovac County | 0 | 14.1.2022 |
| Homeland War | Karlovac County | 0 | 14.1.2022 |
| Museum | Manlayaa Cook | | 144 2022 |
| The four rivers | Karlovac County | 0 | 14.1.2022 |
| Rastoke | Karlovac County | 0 | 14.1.2022 |
| The Napoleon's Magazin | Karlovac County | 0 | 14.1.2022 |
| Grobnik Circuit | Primorje – Gorski | 0 | 10.12.2021 |
| | Kotar County | - | |
| Grobnik Castle | Primorje – Gorski | 0 | 10.12.2021 |
| | Kotar County | - | |

| Čebuhar's House | Primorje – Gorski Kotar County | 0 | 10.12.2021 |
|----------------------------|---------------------------------------|---|------------|
| Cernik Way of the Cross | Primorje – Gorski Kotar County | 0 | 10.12.2021 |
| | | 2 | 10.12.2021 |
| Chapel of the Holy | Primorje – Gorski | 0 | 10.12.2021 |
| Cross in Old Town | Kotar County | | |
| Grobnik | | | |
| Chapel of the Holy | Primorje – Gorski | 0 | 10.12.2021 |
| Trinity | Kotar County | | |
| The country house of | Primorje – Gorski | 0 | 10.12.2021 |
| the nobleman Franjo | Kotar County | | |
| Frankulin | notal County | | |
| Church of St. Philip | Primorje – Gorski | 0 | 10.12.2021 |
| · . | · · · · · · · · · · · · · · · · · · · | U | 10.12.2021 |
| and Jacob | Kotar County | | 12 12 2221 |
| Country complex | Primorje – Gorski | 0 | 10.12.2021 |
| Mayer | Kotar County | | |
| Mountaintop "Crni | Primorje – Gorski | 0 | 10.12.2021 |
| Vrh" | Kotar County | | |
| Dondola trail | Primorje – Gorski | 0 | 10.12.2021 |
| | Kotar County | | |
| Ethno exhibition of | Primorje – Gorski | 0 | 10.12.2021 |
| autochthonous | Kotar County | | 10.12.2021 |
| clothes of rural | Rotal County | | |
| | | | |
| Grobnišćina | | | |
| Gašpar's Mill | Primorje – Gorski | 0 | 10.12.2021 |
| | Kotar County | | |
| Grandmother in the | Primorje – Gorski | 0 | 10.12.2021 |
| stone | Kotar County | | |
| Grobnik Airport | Primorje – Gorski | 0 | 10.12.2021 |
| · | Kotar County | | |
| Grobnik Alps | Primorje – Gorski | 0 | 10.12.2021 |
| G1001111(711)p3 | Kotar County | | 10.12.2021 |
| Grobnik Field | | 0 | 10 12 2021 |
| Grobnik Fleid | Primorje – Gorski | 0 | 10.12.2021 |
| | Kotar County | _ | 40.40.55 |
| Grobnik Labyrinths | Primorje – Gorski | 0 | 10.12.2021 |
| | Kotar County | | |
| Kamenjak | Primorje – Gorski | 0 | 10.12.2021 |
| | Kotar County | | |
| Louisiana road | Primorje – Gorski | 0 | 10.12.2021 |
| | Kotar County | | |
| Roman milestone at | Primorje – Gorski | 0 | 10.12.2021 |
| Kamenjak | • | | 10.12.2021 |
| | Kotar County | 0 | 10 12 2024 |
| The Milkmaid's Path | Primorje – Gorski | 0 | 10.12.2021 |
| | Kotar County | | |
| Podhum Memorial | Primorje – Gorski | 0 | 10.12.2021 |
| Complex | Kotar County | | |
| Regional sports- | Primorje – Gorski | 0 | 10.12.2021 |
| recreational and | Kotar County | | |
| tourist center Platak | , | | |
| Remains of the Roman | Primorje – Gorski | 0 | 10.12.2021 |
| Limes | Kotar County | | 10.12.2021 |
| Limes | Rotal County | L | |

| Risnjak | Primorje – Gorski Kotar County | 0 | 10.12.2021 |
|---|-----------------------------------|---|------------|
| Rječina Canyon | Primorje – Gorski Kotar County | 0 | 10.12.2021 |
| Football Stadium Adela Beba Haramija | Primorje – Gorski Kotar County | 0 | 10.12.2021 |
| Stone bridge Lujzijana at Grobnik | Primorje – Gorski Kotar County | 0 | 10.12.2021 |
| St. Bartholomew's trail | Primorje – Gorski Kotar County | 0 | 10.12.2021 |
| St. Bartholomew Church | Primorje – Gorski Kotar County | 0 | 10.12.2021 |
| Roman Milestone in Lišćevica | Primorje – Gorski Kotar County | 0 | 10.12.2021 |

A4: Conclusion

During the testing period, local communities in all 3 regions showed enthusiasm and support to EXCOVER project by sharing a total of 135 points of interest. The fact that all the POIs that have been added to the innovative tool were suggested by the locals, and in such a high number, is inspiring – especially because quite a few of these locations would have been easily missed by the tourists. By sharing their own visions of what could be interesting to someone outside of their community, these people have decided to openly invite tourists to experience their customs and to catch a glimpse of the everyday life in these three regions.

Although a lot of points of interest were shared, the locals did not provide photographs for many of them. The reason for this could be their average older age and inexperience with technology, since most of them that know about "hidden" or easily overlooked cultural heritage are in later stages of their lives. The local community was active even after all the POIs were added to the innovative tool, as they were leaving comments with corrections and "news" related to some of the landmarks, making sure that the information provided was correct and up to date.

The innovative tool that was created during this project offers many possibilities and it can be easily expanded and upgraded in the future. During its creation, special emphasis was put on its effectiveness and user-friendliness, making it approachable to people of all generations. By adding more regions and translations to new languages, it would be possible to introduce more people to the hidden gems of these easily overlooked places.